An Investigation into the squal line affecting Oman on 14th of April, 2003

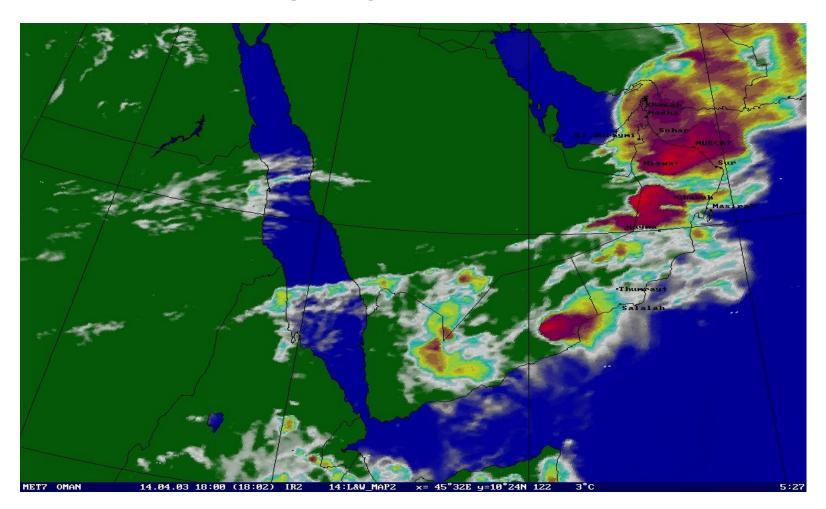
Khalid Khamis Saif Al-Jahwari

Assistant Director of Forecasting and Observing Practices

DGMAN, Oman

- The month of April is considered to be the transition period between the winter season and the summer season in Oman.
- Rain events during this month, if they occur, tend to be intensive and widespread.

A satellite image taken at 18 UTC on Monday, April 14th, 2003



Rain Intensity

- anotable rainfall amount of 82 mm was recorded in Bahla within less than 12 hours from 21:30 LST on the 14th to 07:10 LST on the 15th.
- According to climate records, this rainfall rate is highest ever recorded in northern Oman for the month of April in the last two decades.
- During the same time interval there were other noticeable rainfall rates in Al-Dakhlyah region: 50 mm of rain were recorded in Izki, 42 mm in Bidbid, 44 mm in Samil, 65 mm in Nizwa, and 42 mm in Birkat Almouz.


Causalities and Property Damage

20 deaths and a lot of property damage



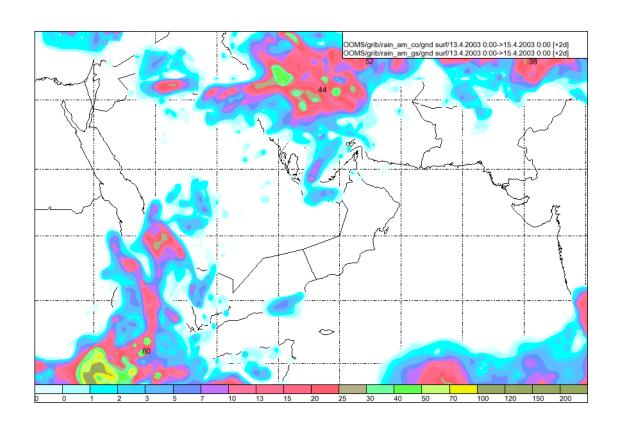
alid Al-Jahwari-Oman-Met-DGMAN khalid_khamis@hotmail.com

Causalities and Property Damage



Khalid Al-Jahwari-Oman Met-DGMAN-khalid_khamis@hotmail.com

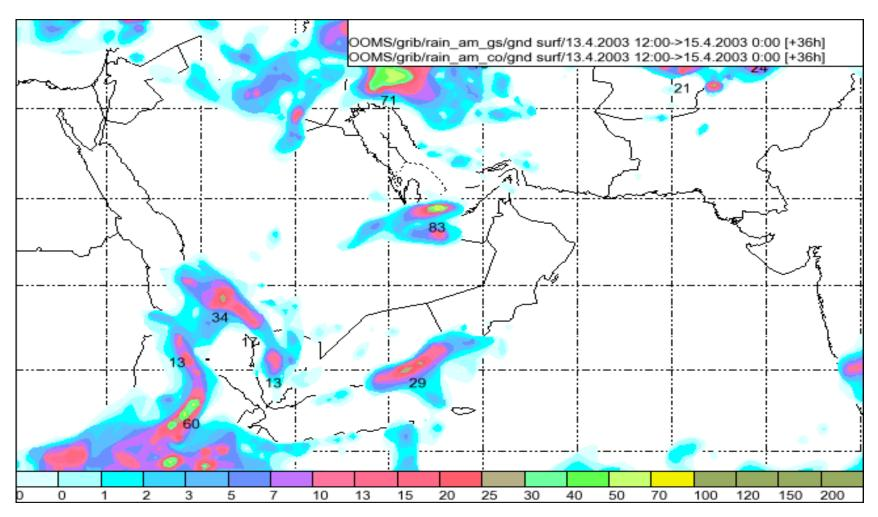
Model Guidance: ORM's 48 hour forecast of total 48 hour rainfall valid at Tuesday 00 UTC.



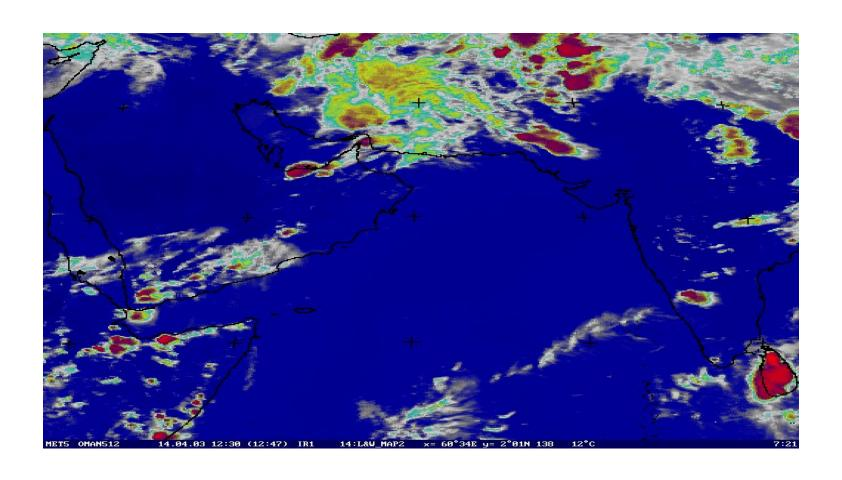
Model Guidance:Bracknell's 48 hour forecast of total 24 hour rainfall valid at Tuesday 00 UTC.



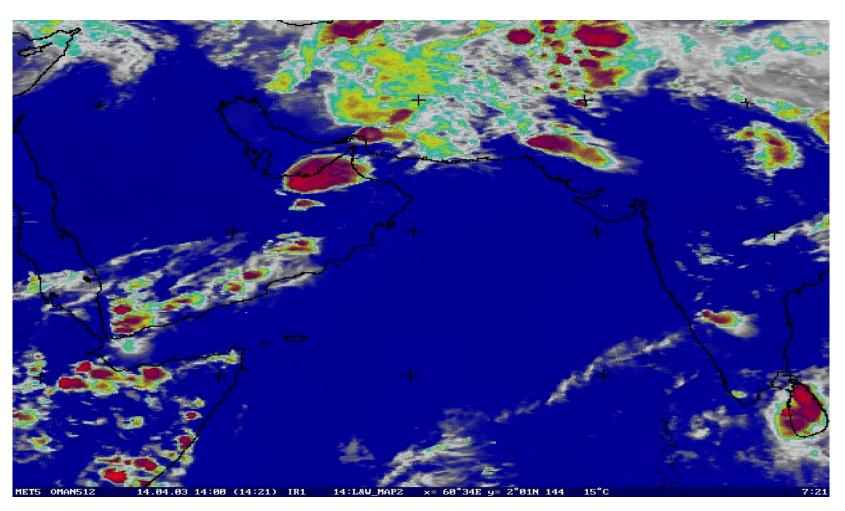
Forecast based on Sunday's ORM 12 UTC run.



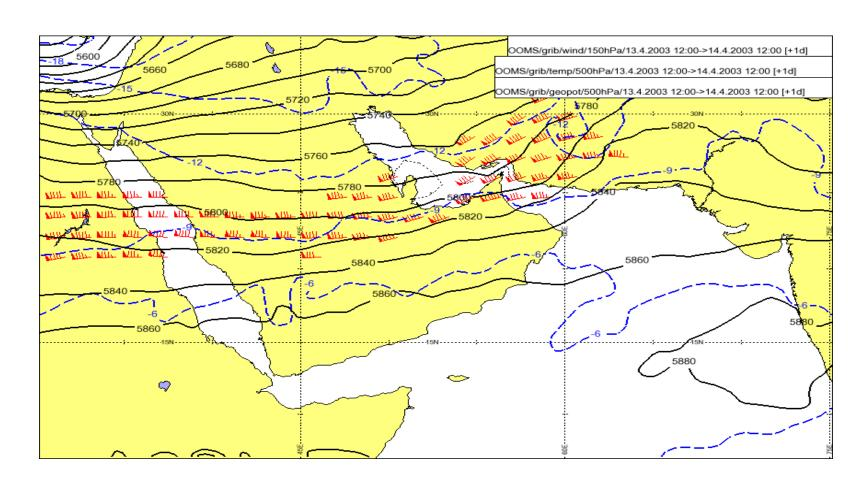
A satellite image taken at 12:30 UTC on Monday, April 14th, 2003.



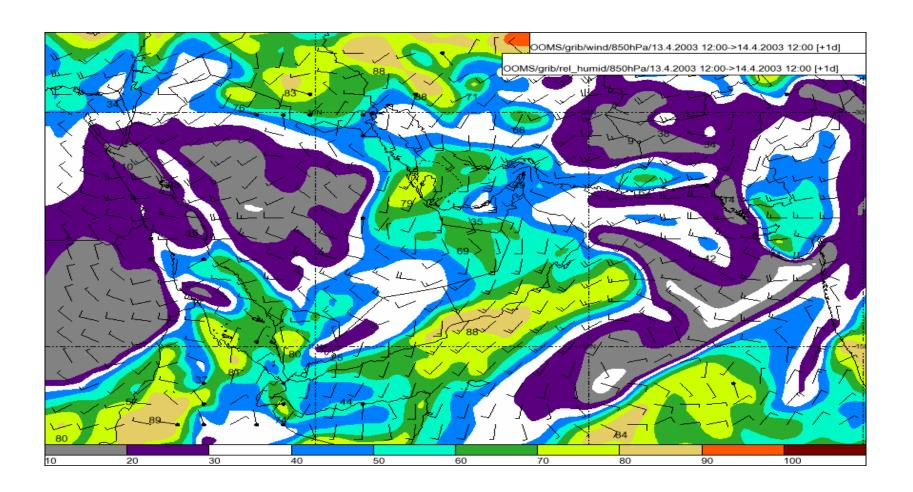
A satellite image taken at 12:30 UTC on Monday, April 14th, 2003.



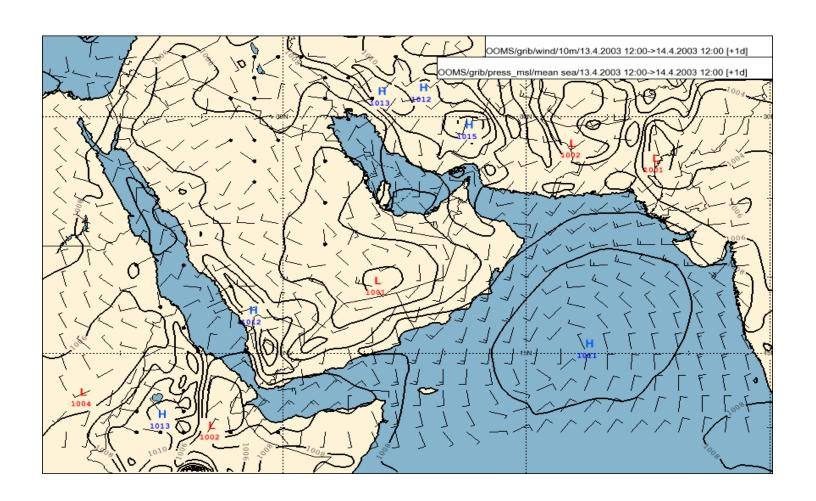
ORM's 24 hour forecast of 500 hpa geopotential heights / temperature and 150 hpa winds greater than 85 kt valid at Monday 12 UTC



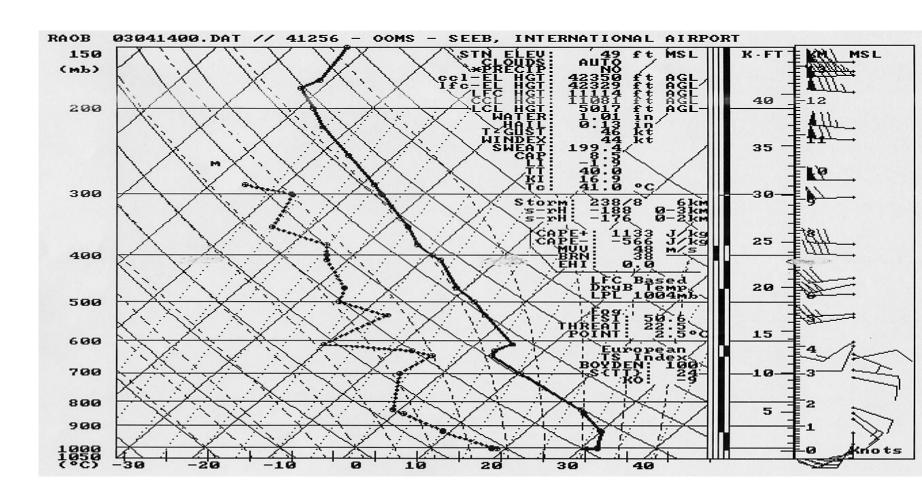
ORM's 24 hour forecast of 850 hpa winds / Relative Humidity valid at Monday 12 UTC.



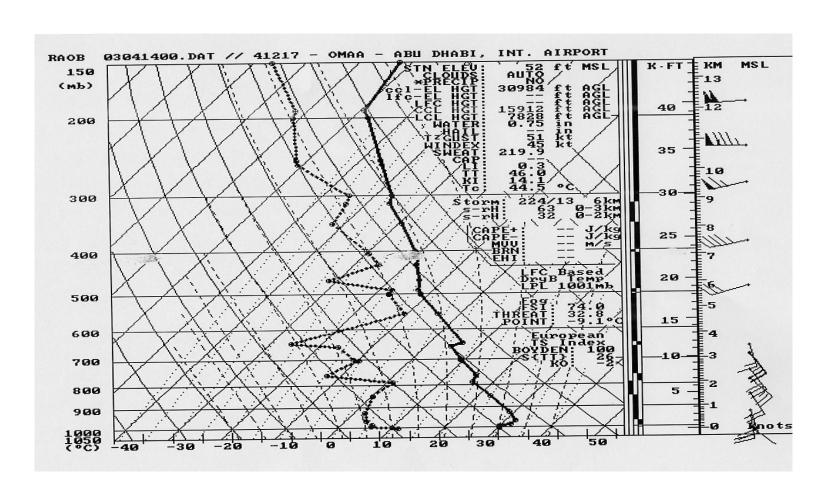
ORM's 24 hour forecast of 10 m winds and mean sea level pressure valid at Monday 12 UTC.



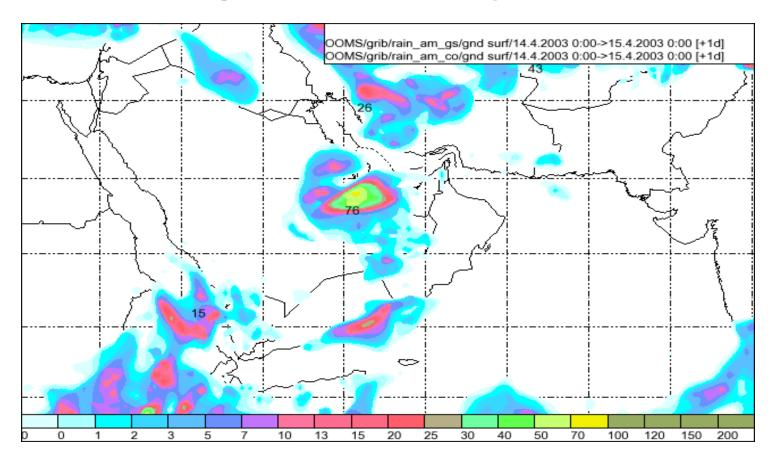
Muscat's Skew-T diagram on Monday 00 UTC



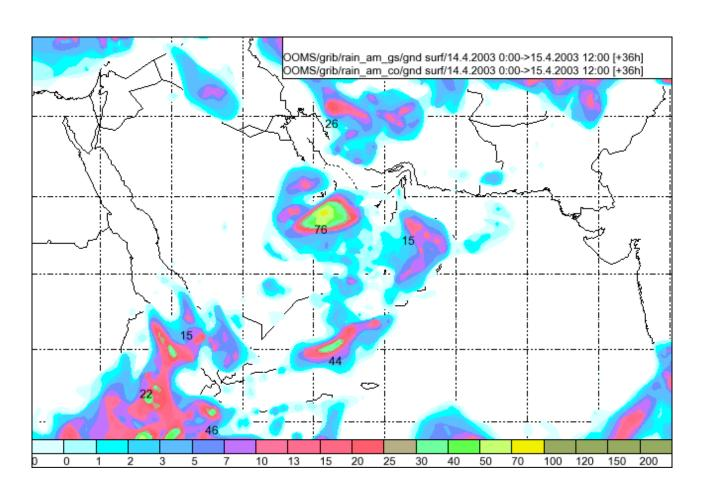
Abudhabi's Skew-T diagram on Monday 00 UTC.



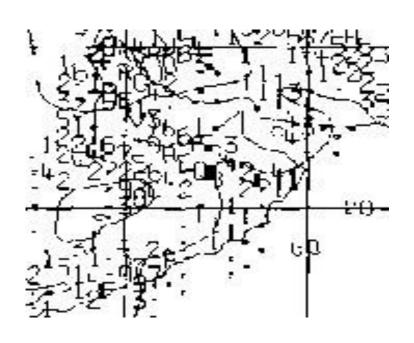
24 hour forecast of total rainfall ending at Tuesday 00 UTC

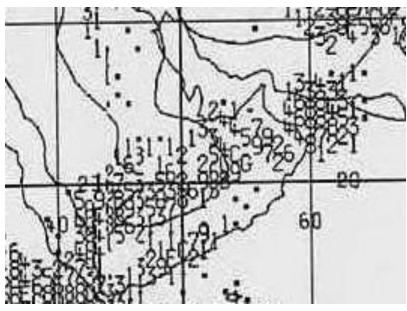


ORM 36 hour forecast of total rainfall ending at Tuesday 12 UTC.

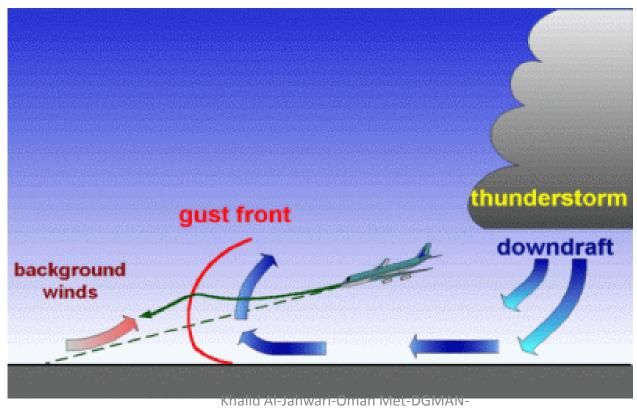


24 /48 hour total rain forecast valid at Tuesday 00 UTC /wed 00 UTC from Bracknell model





 Wind Shear and New Cell Formation along the Gust Front.



alid Al-Janwari-Oman Met-DGMA khalid khamis@hotmail.com

Wind Shear and New Cell Formation along the
 Gus

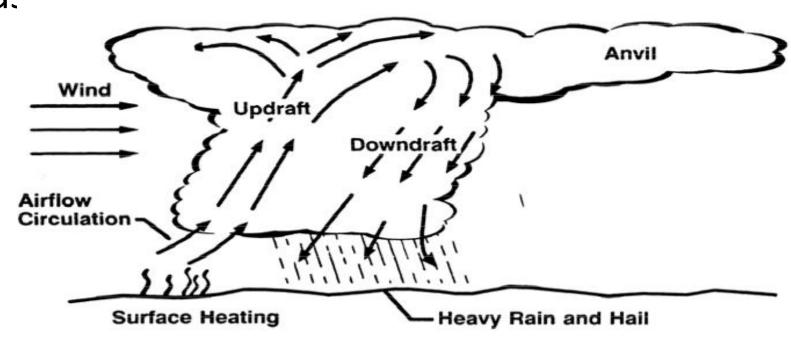

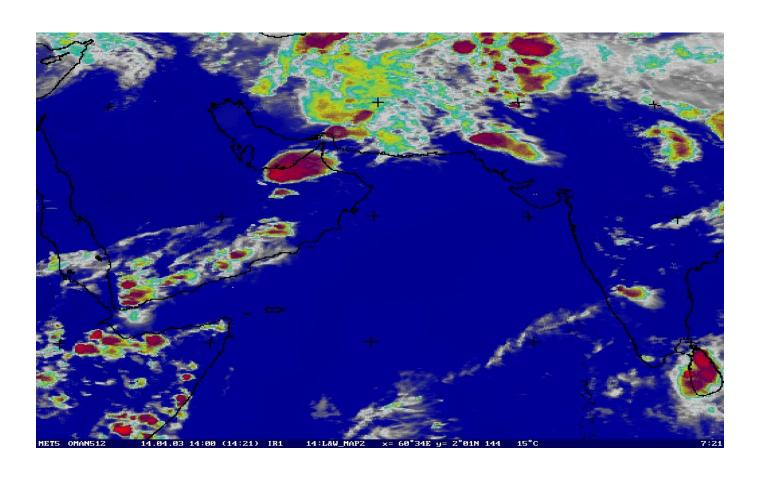


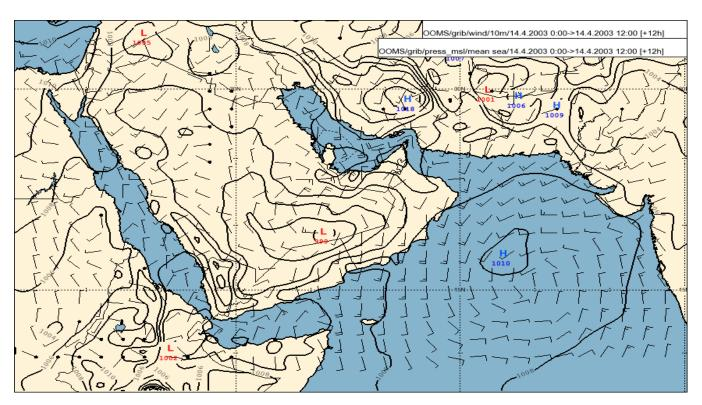
Figure 3. Severe frontal thunderstorm anatomy.

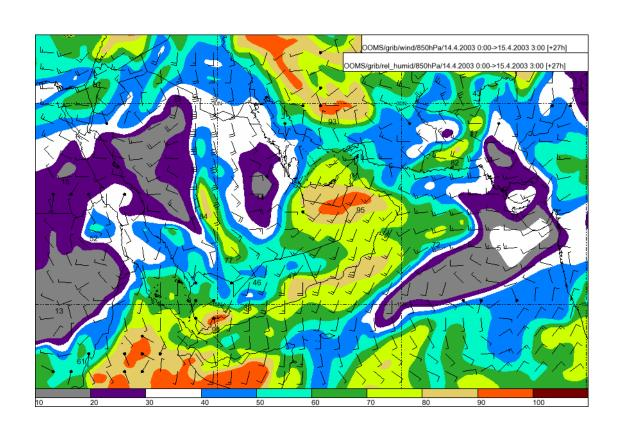


A satellite image taken at 14:00 UTC on Monday, April 14th, 2003.

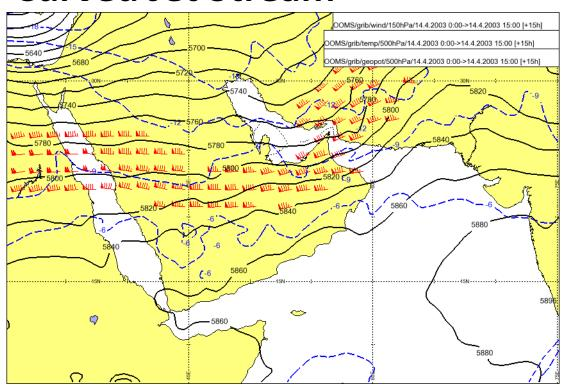


2. Moisture Feeding: Low Level Jet at 850 hpa.

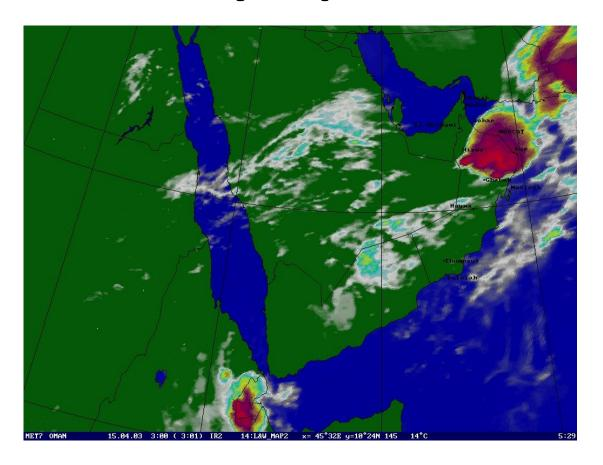




3- Curved Jet Stream



Satellite image taken at 03:00 UTC on Tuesday, April 15th, 2003.



• E	nd	l		•••	• • •	• • •	
-----	----	---	--	-----	-------	-------	--

• Thank you.....