


Weather Satellite

Web Based Visualization and Data Centers

Ibrahim Al Abdulsalam i.alabdulsalam@met.gov.om






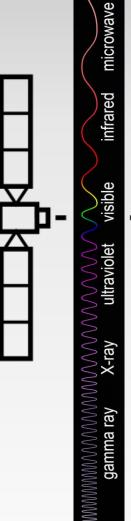


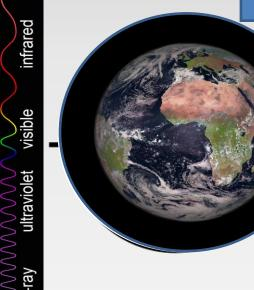














More improvement in:

- *Observation
- *Science
- *Methods to process and visualize data
- *Accuracy
- *Correction
- *Calibration













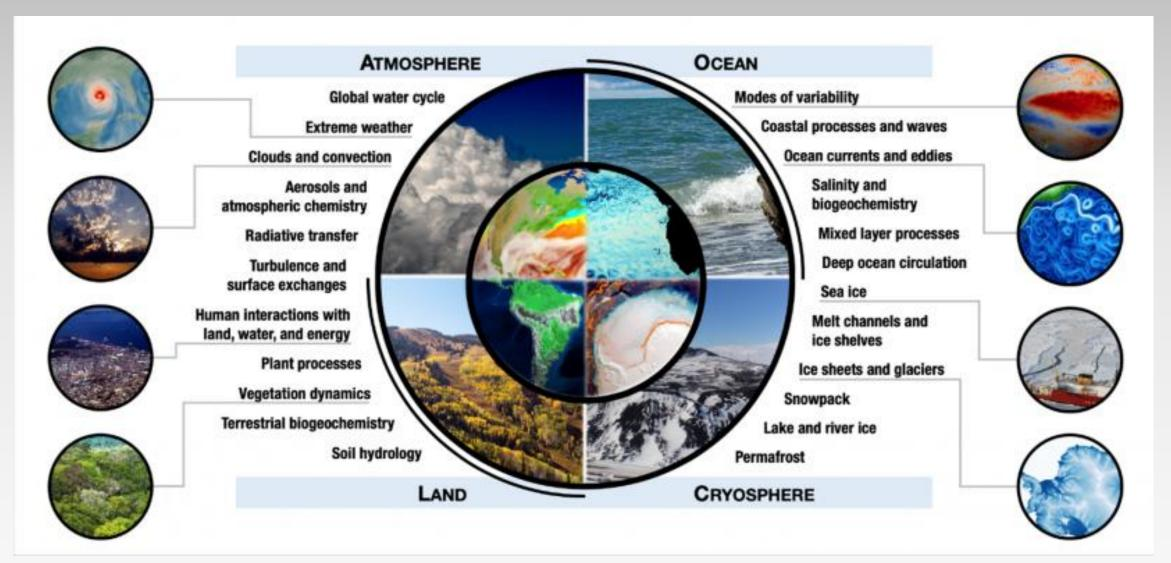


Image courtesy of Paul Ullrich, University of California, Davis

Use of Electromagnetic Wave







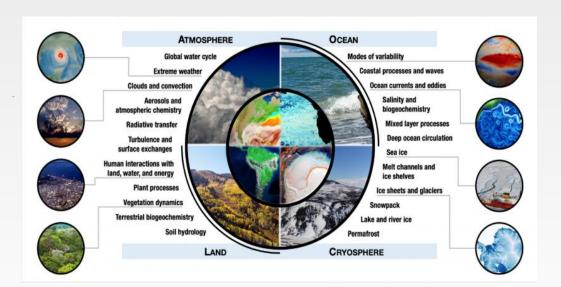


بلطنة غمان اراة انتقل والاتصالات وتقتية المعلومات Sultanate of Oma Ministry of Transport, Communications an Information Technolog



Anything in the Earth system and its atmosphere:

Emit, reflect, scatter or interact with electromagnetic waves at different wavelength and in many different ways relative to its physical states, processes, motions, chemistry, compositionetc





Satellites

observe electromagnetic waves



Processing and Visualization

observation is translated to data and images revealing the physical states, processes, motions, chemistry, compositionsetc



Products of Higher Level

Al, Machine learning, NWP and Numerical analysis and Reanalysis

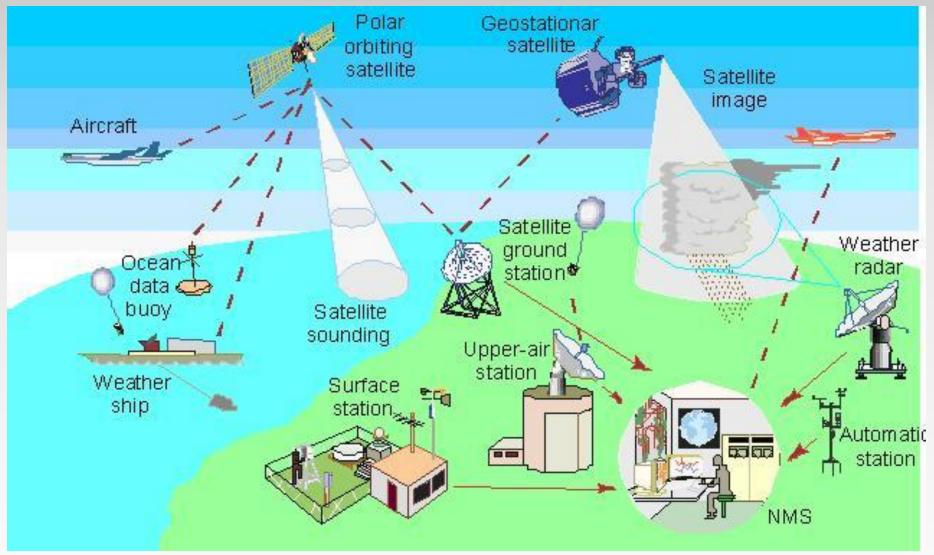
- Correction
- Calibration
- New methods and techniques




















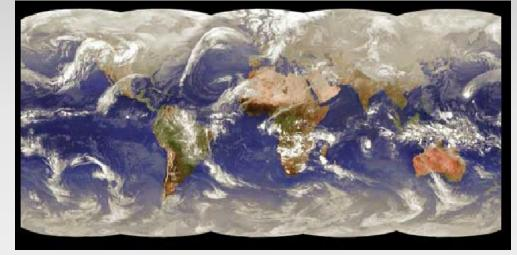




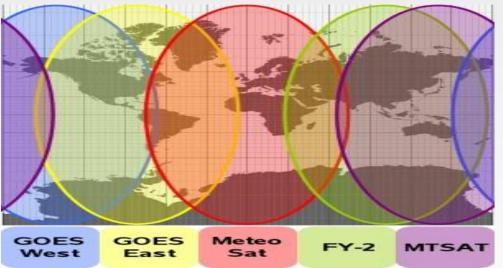


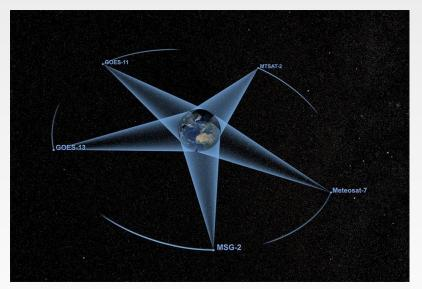


Satellite coverage














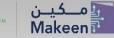







Polar Orbiting Satellite



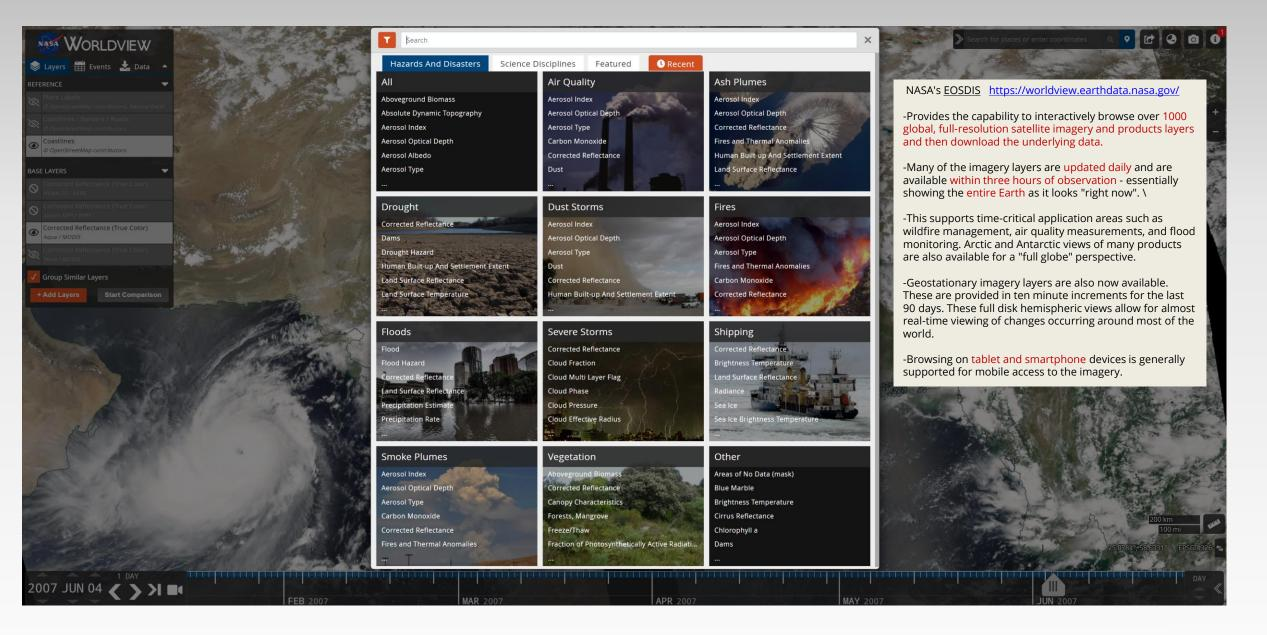


One Polar Orbiting Satellite





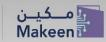












للطنة غمان (أو النقل والاتصالات وتقنية المعلومات Suitanate of Om Ministry of Transport, Communications a Information Technolo

- -TC Formation and Development
- -True color image
- -Brightness Temperature
- -Satellite Track

TC intensity Estimation

- -SACTON
- -Compare Mekuno And Kayarr
- -Use Google earth to plot locations
- -QGIS plot location and images
- TC historic best track over Arabian Sea

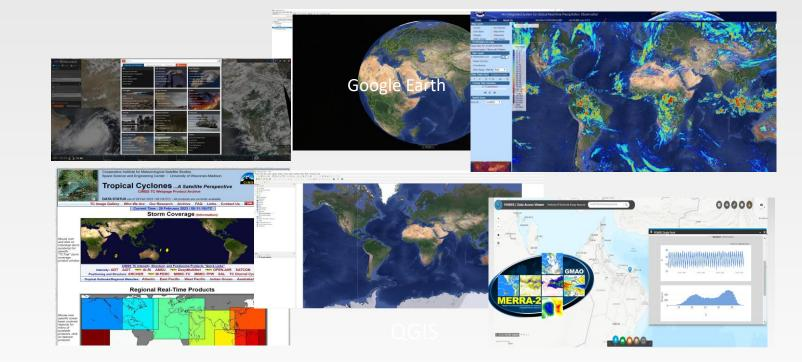
TC Flash Floods and Its impacts, Soil Moisture

- Case of Flash Flood over Pakistan
- -CHRS update

- -Sea Surface Temperature
- -Compare SST before and After TC Mekonu
- -See Also TC Kyarr 2019 Oct 28

Look at the SST Globally / Seasonally

- Global distribution of sea surface heat
- Sea Current impacts
- Cold fronts impact over the Gulf water
- Monsoon impact 20 July 2018
- TC Shaheen!



Monthly Rain (mm)







Analyzed Area

Do we have more time!















https://worldview.earthdata.nasa.gov/?lg=false&t=2023-03-04-T17%3A42%3A10Z



https://power.larc.nasa.gov/data-access-viewer/



http://tropic.ssec.wisc.edu/tropic.php

International Best Track Archive for Climate Stewardship (IBTrACS)

https://www.ncei.noaa.gov/products/international-best-track-archive



https://rainsphere.eng.uci.edu/

Thank You